SOUTH & WEST PLANS PANEL

THURSDAY OCTOBER 26TH 2023



APPLICATION: 22/06335/RM

PROPOSAL: Reserved matters application for 50 dwellings and 4 apartments to outline permission 21/10203/OT

ADDRESS:

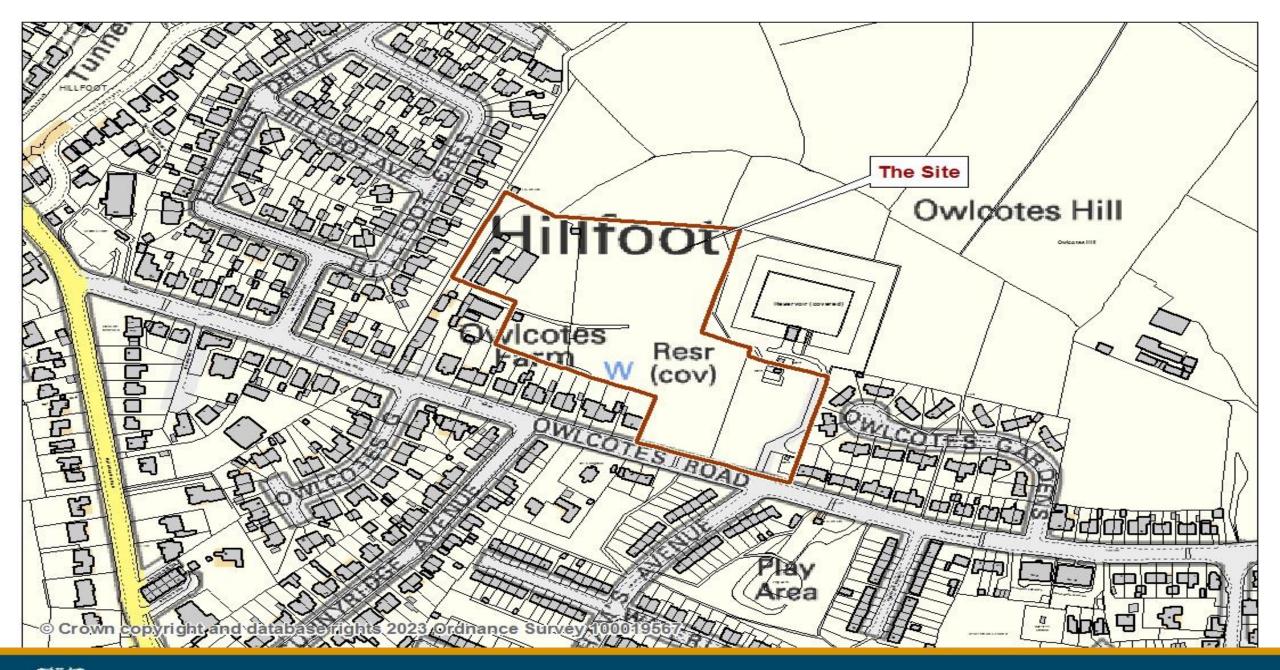
Land Rear At Owlcotes Road

Pudsey

Leeds









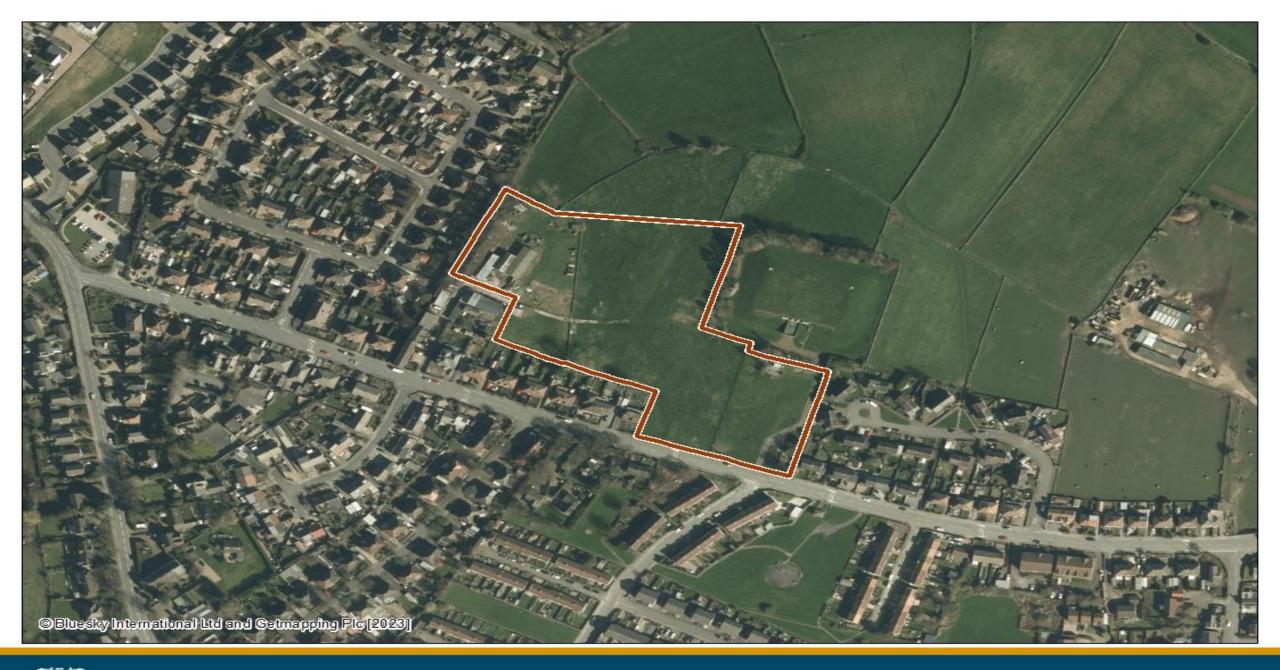














Figure ₹. View of information must and reservoir porth of Parcel B.



Figure 8:
View along track from farm buildings towards content boundar







Site Layout Owlcotes Road Pudsey



1500 @ 41



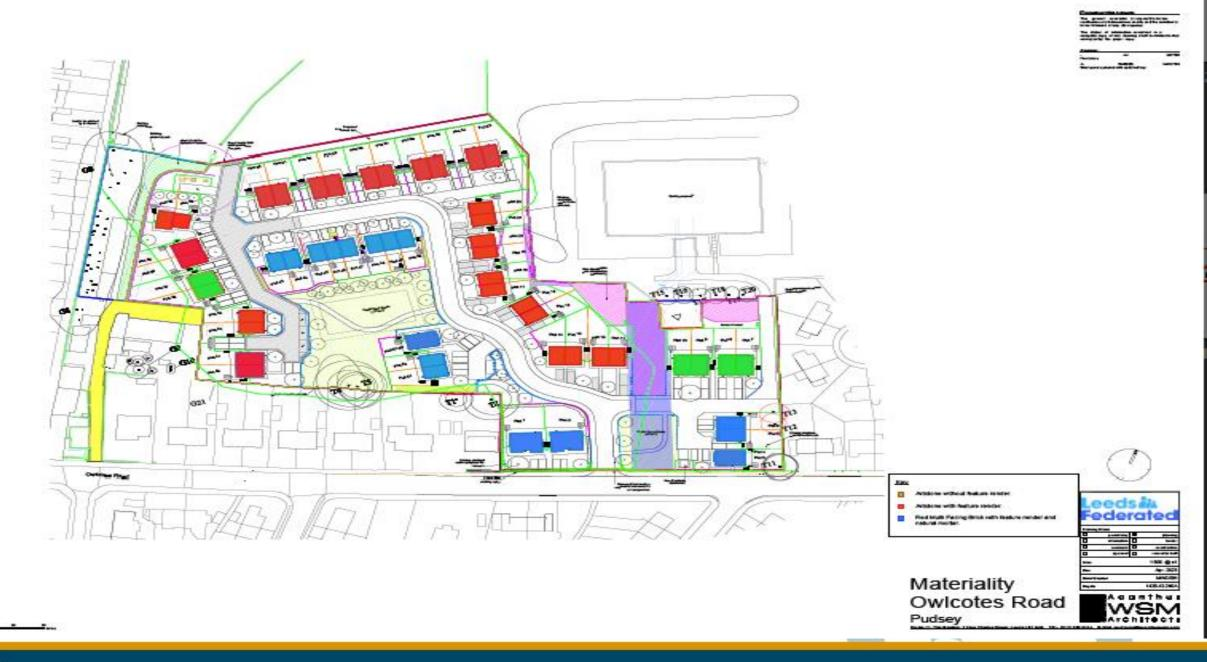










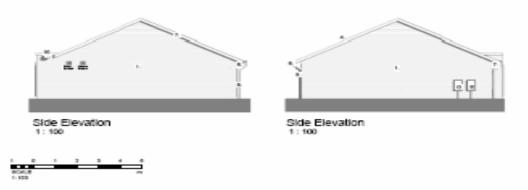


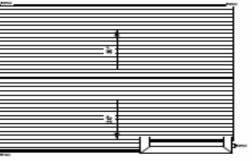


Front Elevation Facing South
1: 100

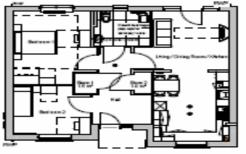


Rear Elevation Facing North






Roof Plan 1:100



Ground Floor Plan 1:100



Plots 1&2 G.A. plans & Elevations Owlcotes road, Pudsey

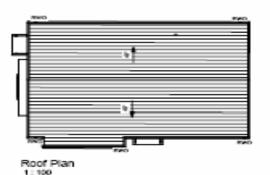


65 Associace Wite Anches ex (a).
The general contractor is engagerable for the verification distinguishment on side artifact in the information of any disregards.
The states of information contained in a compater capy of this strends with the facility of the contractor of the contra

P1 Semidated and up to 00:04:20 to 2 medical floor community of the Carlotte panel of that is block or characters and the Carlotte panel of that is block or characters.

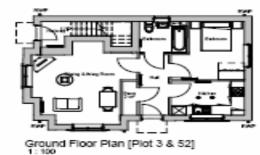


Statis 11, 7King Charles State, Lessis, LSI SLS removalanthamelysis 10110-202316. englasylvantage combinens com





First Floor Plan [Plot 4 & 51]



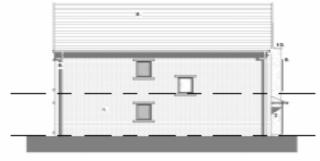




Front Elevation 1:100



Side Elevation



Rear Elevation 1:100



Side Elevation 1:100



Plots 3&4, 51&52 G.A. plans & Elevations

Owlcotes road, Pudsey

Static 11, 20kg Chales Steel, Leels, LSI SLS remotionburghous 10113-203316. and without against an in-

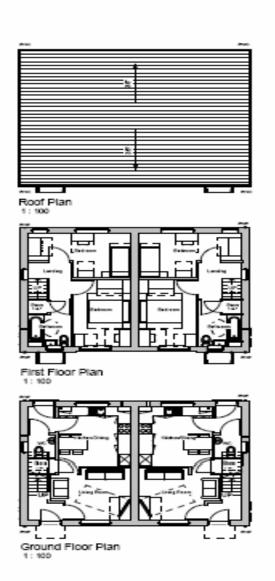


10 Acceptive WER Architecture The general contractor is responsible for the verification of dimensions on site and the analysis to be informed of any discrepancy. The status of phoneston consisted in a

Description P1 Sheet headers and other school and discountry









1971, Good by Book Farmed Book, 1986, Subsequilibrates 2. STO-Milder segment of with the property or transfer School and Group (SA), 70(4) (IPVC Western France) Silver TWo Steps interleaving Committee Step State Sales of C. Commission for the Sales and Sales Sales and Control plans & Militaring Plants Color Street TAS UPVC State. 9.Florid matelling rest. Arthur As Copy (NA, 2016). 10. Proceedings of a paging Colors to match methods Deptherpine plant energy th strikes and long. Ges Meier Ben. Owlcotes road, Pudsey Been tone for Diggs (pix Obsessor Classing) Lackading global, 1975, observe Aberlanch internal hardwise better including parts.

Plots 43,44 & 53,54 G.A. Elevations



C. Asserbus WER Archeste Unit. The general contractor is responsible for the verification of dimensions or site and the anches into be informed of any discrepancy. computer copy of this distance shall be larged to the larged to that community the paper copy.





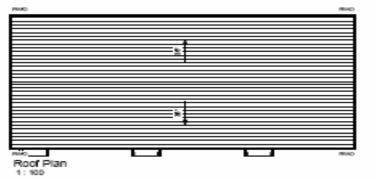




Rear Elevation 1:100

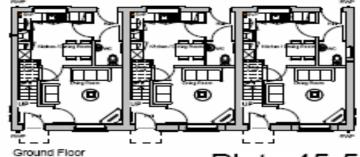






First Floor Plan

1:100



Plots 45-50 G.A. plans & Elevations

General Notes

and shown on referencements

Owlcotes road, Pudsey

State 11, 200g Chales Steen, Leeb, LSI SLS remotationering 10110-2003816. Innet winter @esertamenings

 SEC-Violen approach for the Benefit colored and at the colored colored. State six time (NA 7015) IPVO Visitor Plane Stilling This Stips interfering Secretar Start Silver Silling WyS, Iron Personners Freite ent San Bell most forces.

 Acceptive WER Architecture Col. The general contractor is responsible for the verification of dimensions on site and the exhibit into be informed of any discrepancy. The status of information consistent in a

Description

grided on all clarations.

Date listand by

Tillhold WEST Freedom

Militaring Stores Dated Store Table UPAC State

Office Installanton Advanta Cop (NA, 1986)

10. Present matel suping Colour to match metities 11. Programmy plants gland campy with stricted and frings.

Day Maker Stee. Description for

Digging Steeres Garing Landradine glassing 1920's observer, Mandrack Internal Authorit behind tradesition passed.



24-02-23 Drawn/Checked 1425-42-AWSM-XX-XX-DR-A-220

S2 Rev












































	preterious		
	information		
	comment		corat
D	approval	CJ.	necorá
Sole			1:500
Clean			May.
DrawnClinis	94		MW
			1426.42

Site Layout Owlcotes Road Pudsey





APPLICATION: 20/02710/FU

PROPOSAL: Demolition of existing building and construction of a 30 Storey residential development totalling 345 apartments with ancillary commercial/community space, landscaping, car and cycle parking and external and internal amenity space

ADDRESS:

Cartwright House

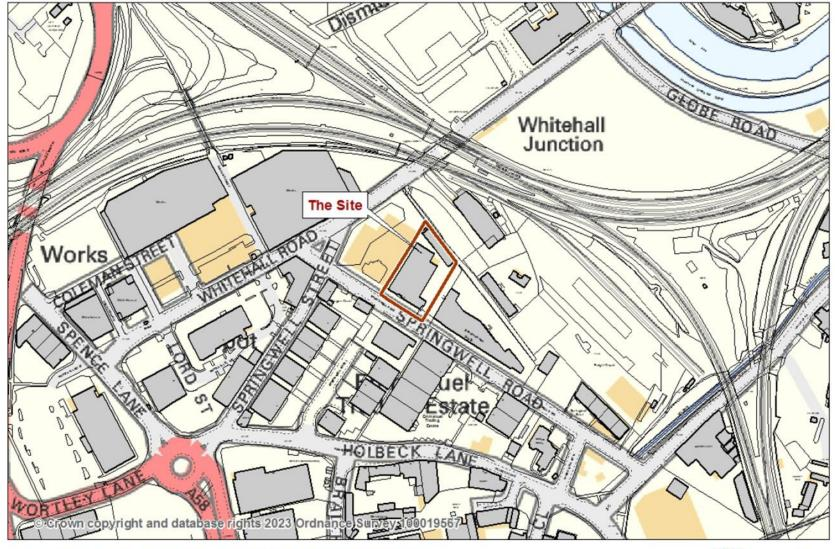
Springwell Road

Holbeck

Leeds

LS12 1AX

SALATION OF THE STATE OF THE STATE



PLANS PANEL PRESENTATION

SCALE 1:2500







PLANS PANEL PRESENTATION

SCALE 1:2500





3.0 HOLBECK NEIGHBOURHOOD PLAN

HOLBECK NEIGHBOURHOOD PLAN

KEY


- Site Boundary

- Holbeck Urban Village

- Holbeck Neighbourhood














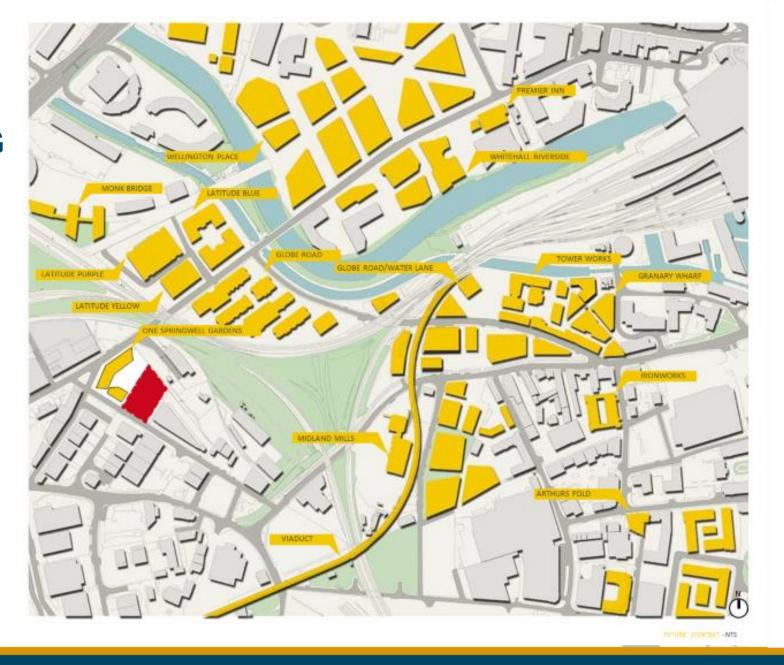








EMERGING CONTEXT



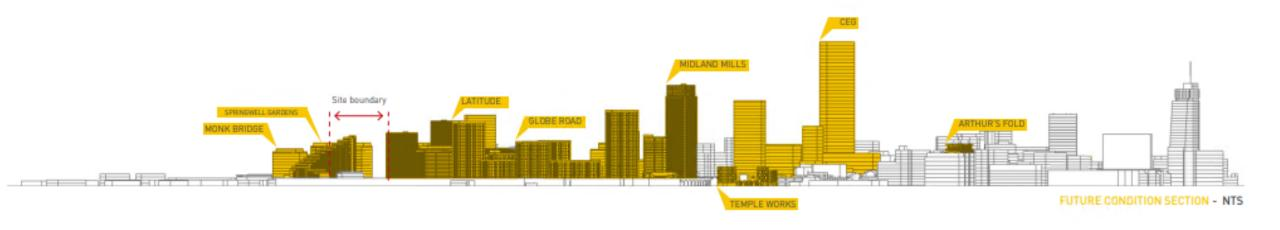


4.3 SCALE STUDY

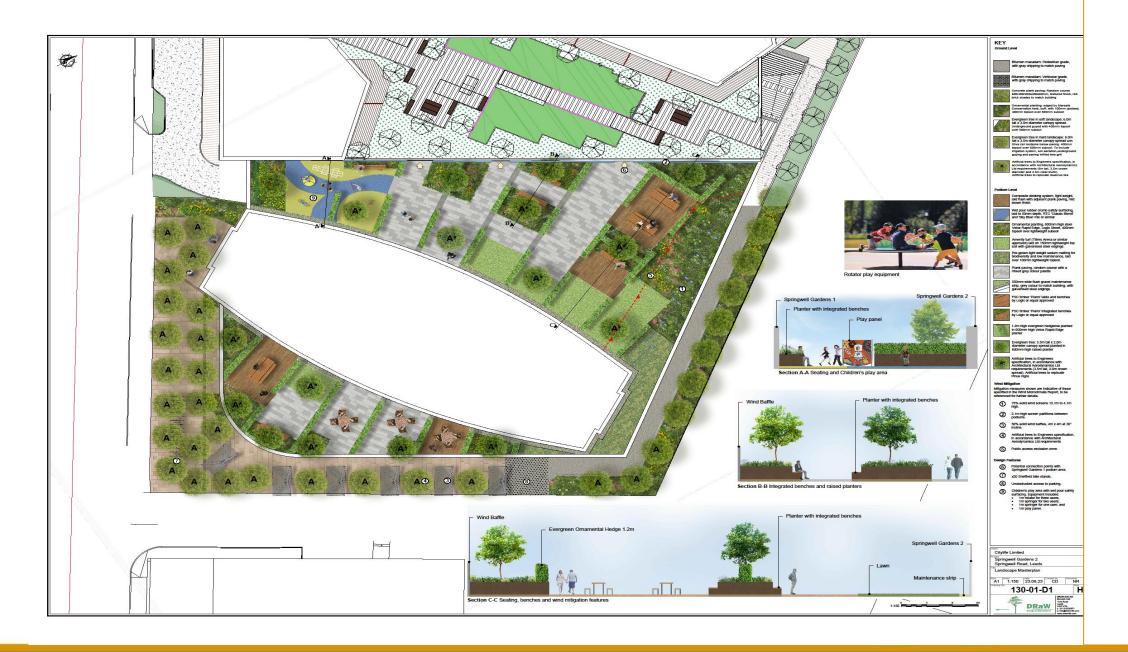
EXISTING CONDITION - Whitehall Road Area and Holbeck Urban Village



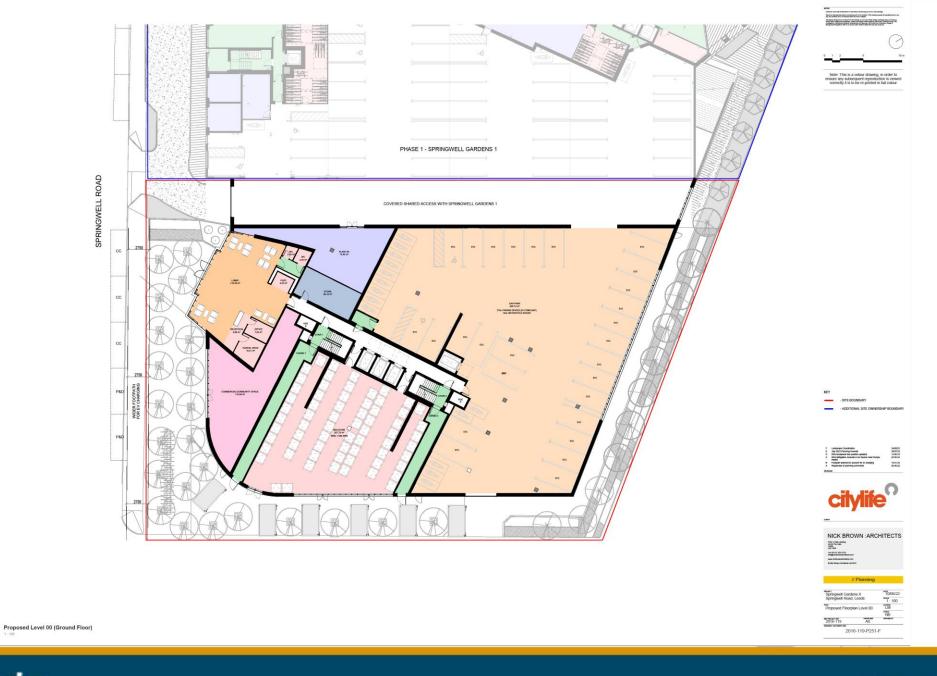
FUTURE CONDITION - Whitehall Road Area and Holbeck Urban Village



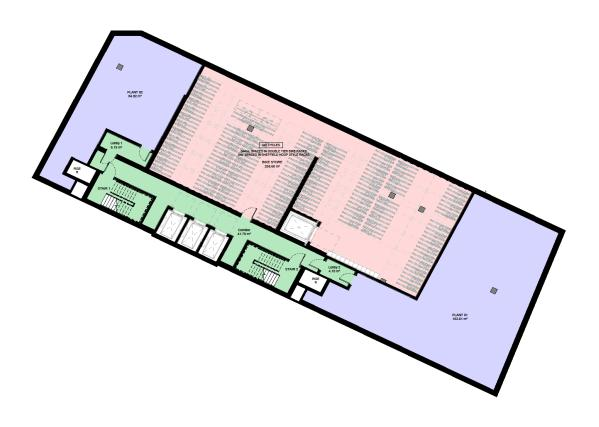












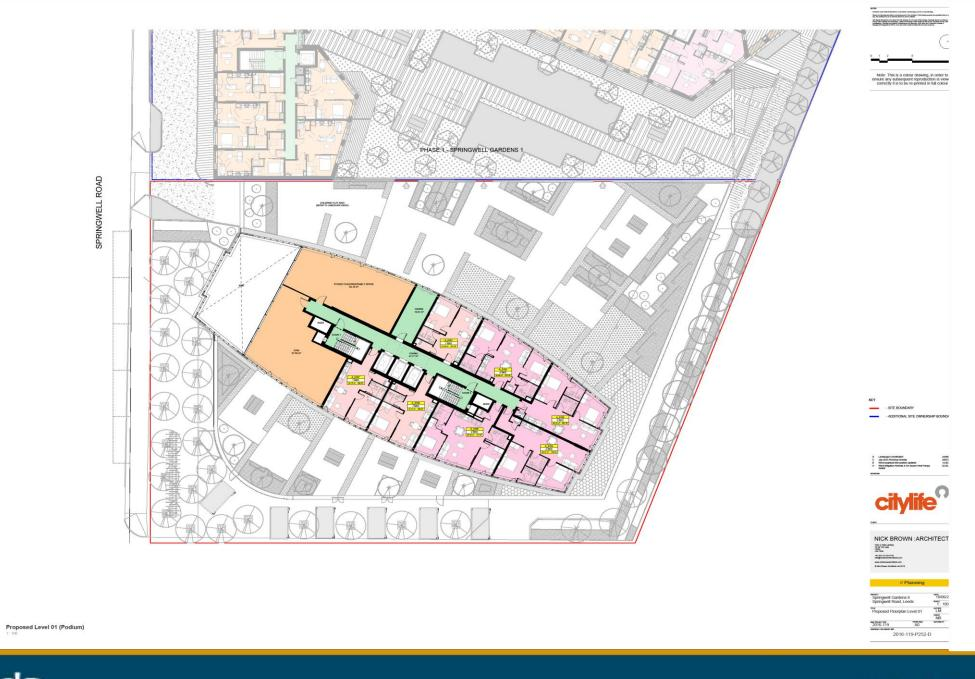
NICK BROWN : ARCHITECTS Springwell Gardens II Springwell Road, Leeds Proposed Floorplan Level -01 2016-119

2016-119-P250-B

Note: This is a colour drawing, in order to ensure any subsequent reproduction is viewed correctly it is to be re-printed in full colour

Proposed Level -01 (Basement)







7.11 POLICY H5 - AFFORDABLE

The proposal provides 7% on site affordable housing units; 24 units in total (mix of 1-bed, 2-bed and 3-bed units, located on floors 02,03 & 04.

PROPOSED 2ND & 3RD FLOORS

KEY

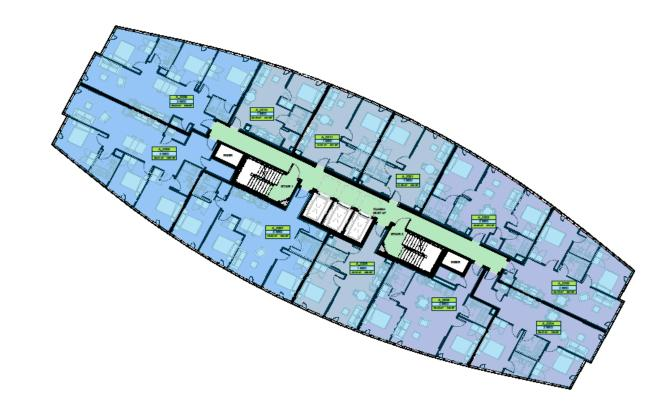


DDODOCED	AFFORDARI	FUNDE

	JED A. 1 01	IDADLE O	
	SQM	SQFT	BEDS
A201	41.9	451	1
A202	62.7	675	2
A203	64.7	696	2
A204	64.0	688	2
A205	68.3	735	2
A206	45.1	485	1
A207	86.6	932	3
A208	98.2	1057	3
A209	90.0	969	3
A210	39.1	421	1
A211	41.9	451	1
A301	41.9	451	1
A302	62.7	675	2
A303	64.7	696	2
A304	64.0	688	2
A305	68.3	735	2
A306	45.1	485	1
A307	86.6	932	3
A308	98.2	1057	3
A309	90.0	969	3
A310	39.1	421	1
A311	41.9	451	1

SUMMARY: FLOORS 02 & 03

	TOTAL NO.		
1 BEDS	8		
2 BEDS	8		
3 BEDS	6		
TOTAL NO.OF AFFORDABLE UNITS	22		

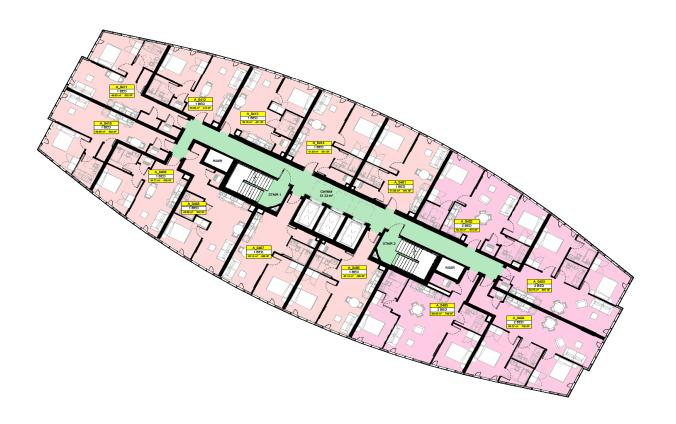




PG 13 2016_119: G05 / DESIGN & ACCESS STATEMENT/ TWO SPRINGWELL GARDENS



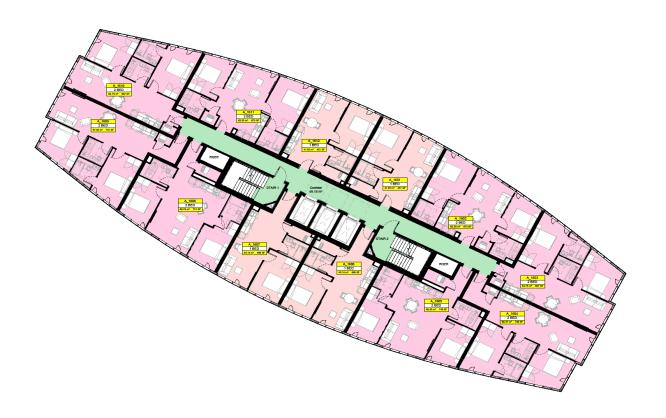




Proposed Levels 04 - 14







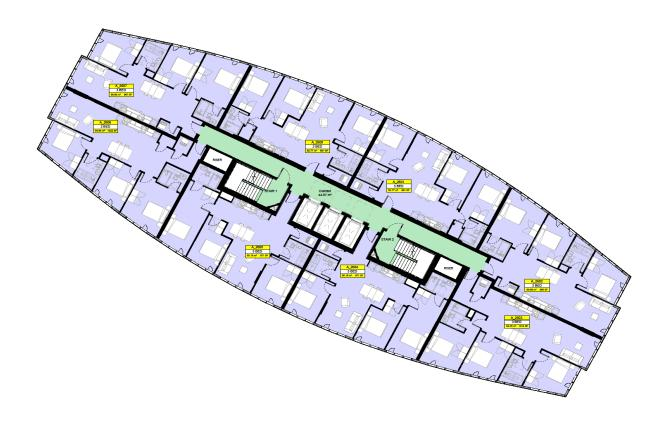
Note: This is a colour drawing, in order to ensure any subsequent reproduction is viewed correctly it is to be re-production in viewed.

CEILY SECTION STATES OF THE PROPERTY OF THE PR

Proposed Levels 16 - 25

1:10

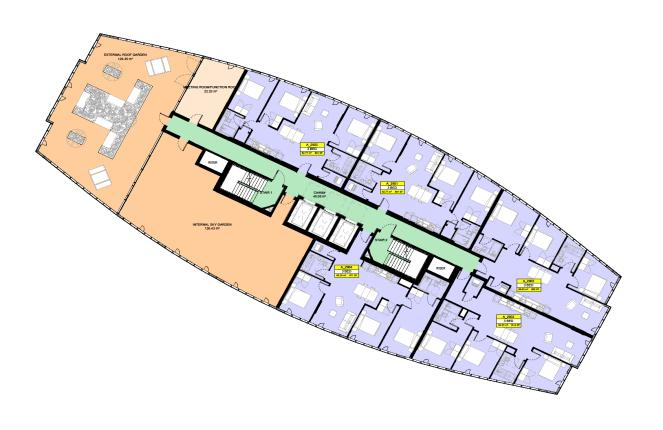




Proposed Levels 26 - 28





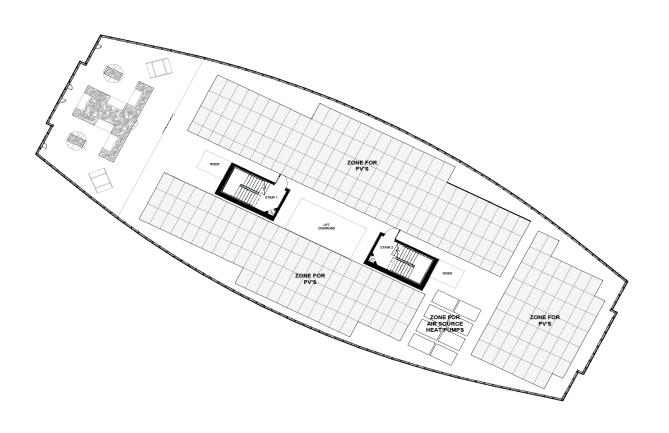


Only figured dimensions to be taken from this density, Do not scale of this density, Dreading based on Ordenica Survey and/or withing neural dreatings - design and density, content subject to the Survey, Structural Survey, Sha Investigation, Parallel and Edukary Transformation and Approvate. What will be the Construction (Design & Management) Regulators 2019 in a rot must set if a latter & Safety Pers has been produced. Note: This is a colour drawing, in order to ensure any subsequent reproduction is viewed correctly it is to be re-printed in full colour NICK BROWN : ARCHITECTS

2016-119-P258-A

Proposed Level 29





Note: This is a colour drawing, in order to ensure any subsequent reproduction is viewed correctly it is to be re-printed in full colour NICK BROWN : ARCHITECTS

> Springwell Gardens II Springwell Road, Leeds

> > 2016-119-P259-C

10/06/22 10:100

Proposed Roof Level



7.15 POLICY H10: PART M4(3)

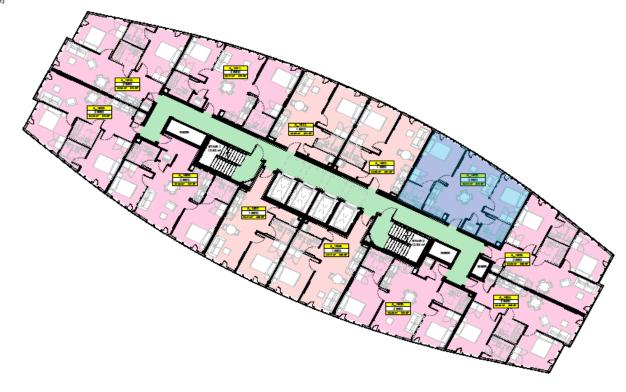
PART M4(3)

The proposal provides 8 wheelchair accessible apartments; apartment 02 on floor levels 18-25 (unit 02 highlighted blue)

This equates to over 2.0% provision.


KEY

- PART M4(3) APARTMENTS




PG 16 2016_119: G05 / DESIGN & ACCESS STATEMENT / TWO SPRINGWELL GARDENS

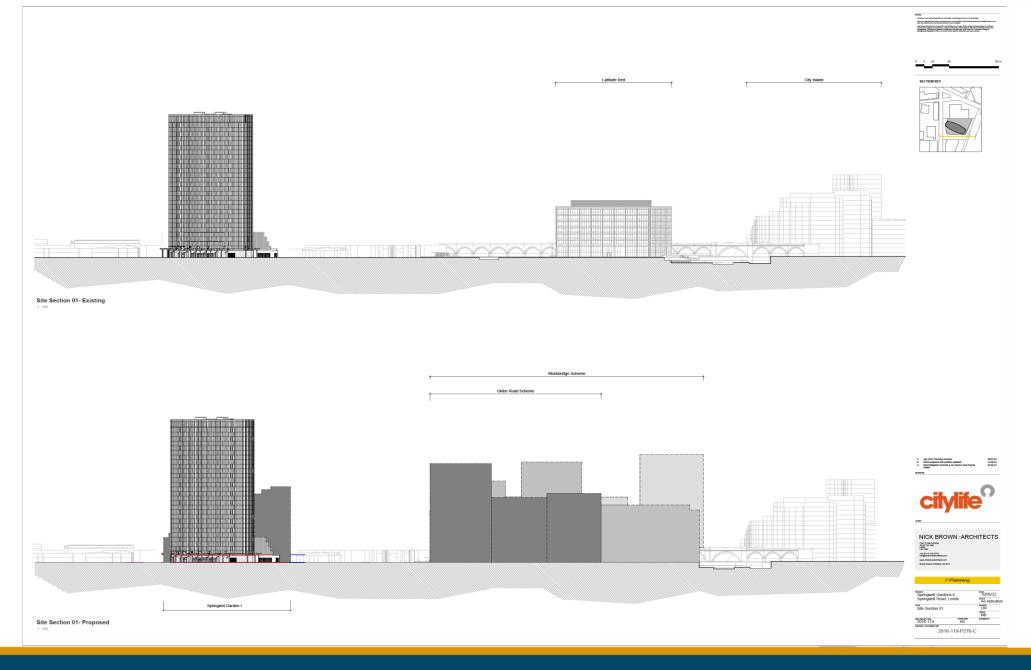




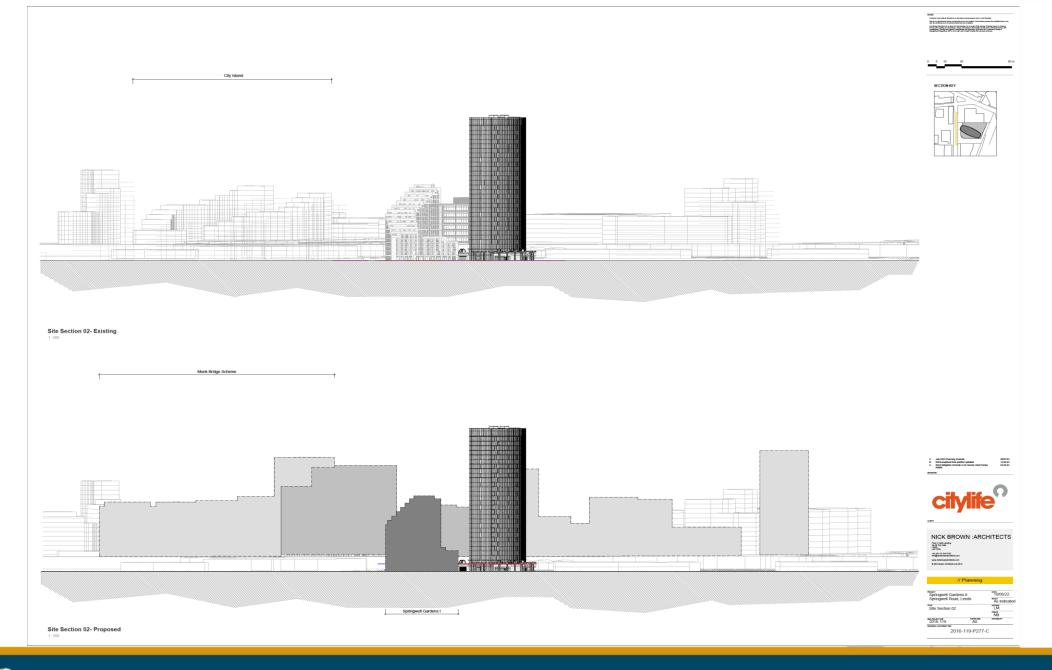




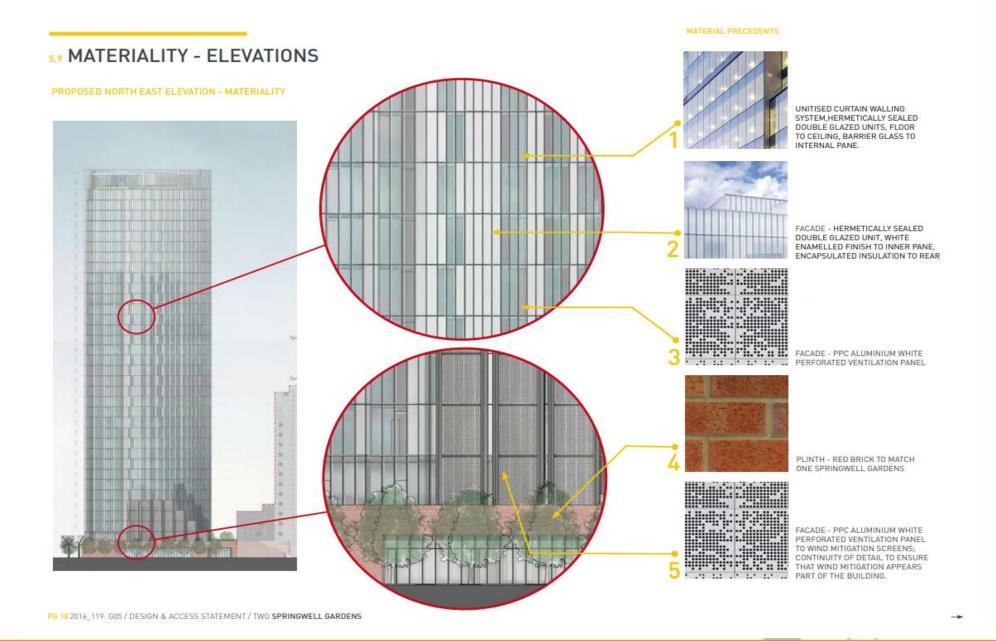






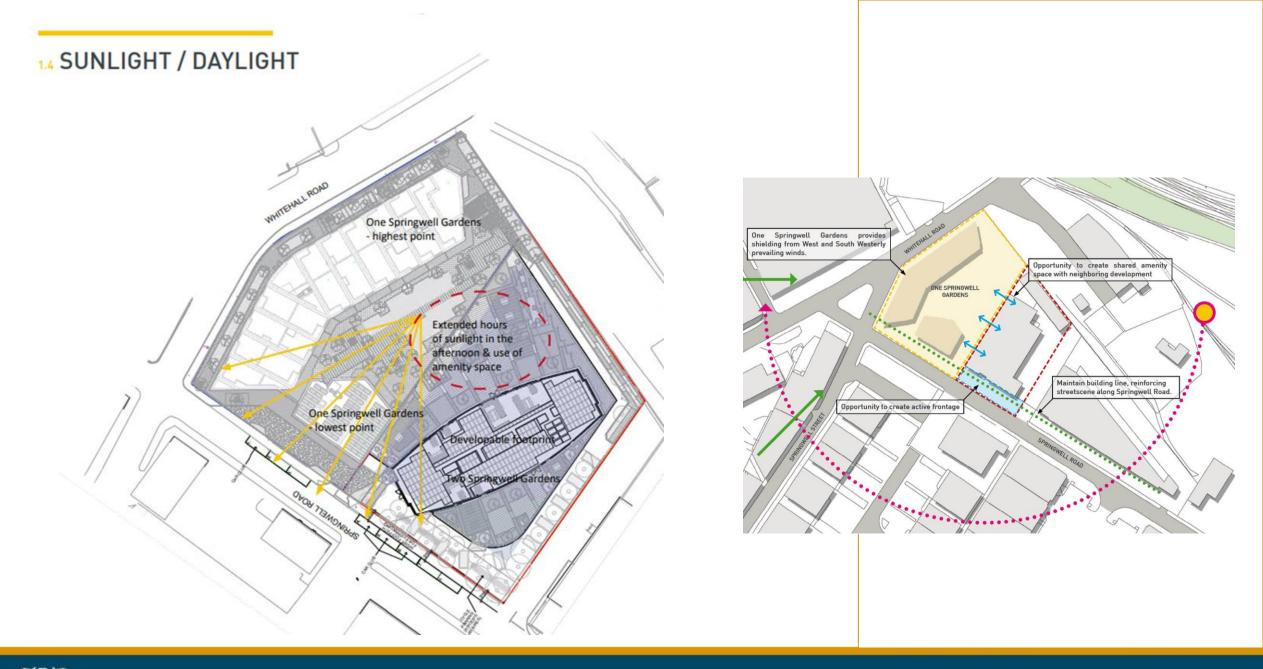




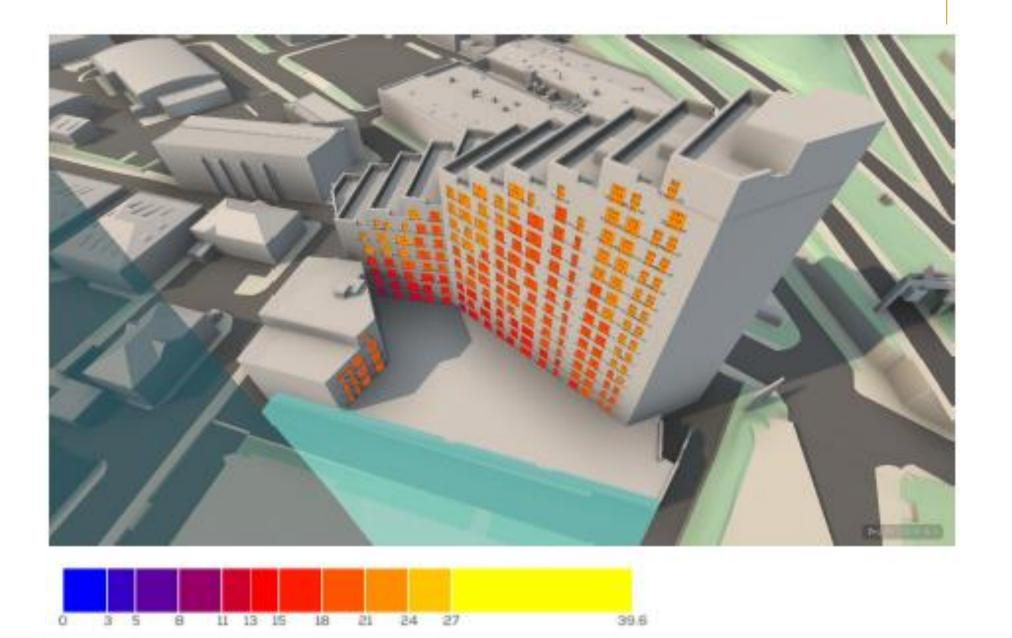


















































APPLICATION: 23/05968/S106

PROPOSAL: Application under S106A for the modification or discharge of Planning Obligations pursuant to Section 106A of the Town and Country Planning Act 1990 Application to vary the existing S106 Agreement (S106) to application 18/01501/OT to remove the build to rent /

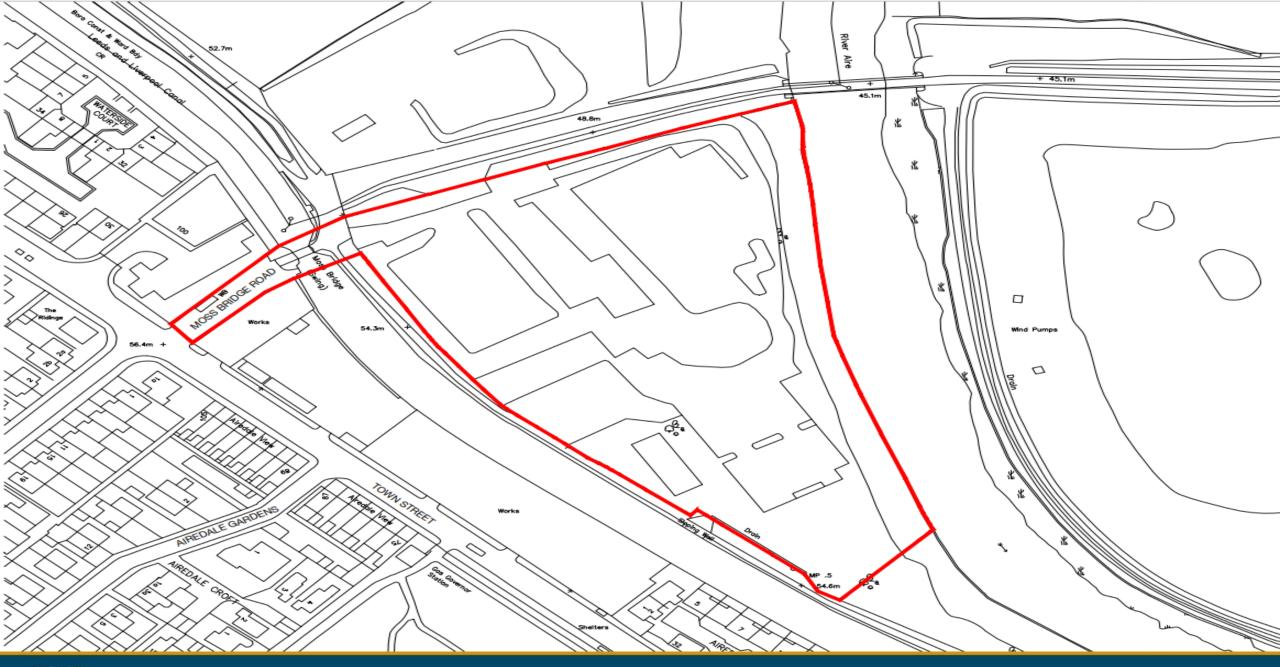
PRS covenant

ADDRESS:

Land At Former Airedale Mills
Moss Bridge Works
Town Street

Rodley















SOUTH & WEST PLANS PANEL

THURSDAY 28th September 2023



